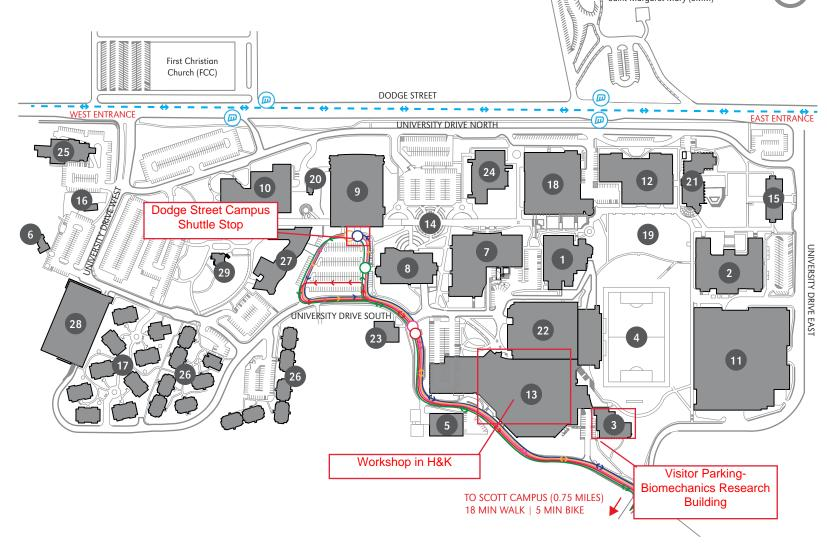
DODGE CAMPUS TRANSPORTATION/SHUTTLE MAP Saint Margaret Mary (SMM)

- Allwine Hall (AH)
- Arts & Sciences Hall (ASH)
- Biomechanics Research Building (BRB)
- Caniglia Field (CF)
- Central Utilities Plant (CUP)
- Child Care Center (CCC)
- College of Public Affairs & Community Service (CPACS)
- Barbara Weitz Community Engagement Center (Weitz CEC)
- Criss Library (CL)
- Durham Science Center (DSC)
- 11 East Parking Garage (EPG)
- 12 Eppley Administration Building (EAB)
- 13 Health & Kinesiology Building (H&K)
- 14 Henningson Memorial Campanile (HMC) (clock tower)
- 15 Kayser Hall (KH)
- 16 Landscape Services (LS)
- 17 Maverick Village (MV)
- Milo Bail Student Center (MBSC)
- 19 Pep Bowl (open space)
- 20 Resource Conservation & Recovery Area (RCRA)
- Roskens Hall (RH)
- 22 Sapp Fieldhouse (SFH)
- 23 Sculpture & Ceramics Studio (SCS)
- 24 Strauss Performing Arts Center (SPAC)
- Thompson Alumni Center (TAC) 25
- 26 University Village (UV)
- 27 Weber Fine Arts Building (WFAB)
- 28 West Parking Garage (WPG)
- 29 6533 University Drive South





NEWMAN CENTER/DODGE SHUTTLE



DODGE/SCOTT/CENTER CAMPUS SHUTTE



SCOTT RESIDENT EXPRESS SHUTTLE



PACIFIC ST. GARAGE/LIBRARY SHUTTLE



MAMMEL/LIBRARY SHUTTLE

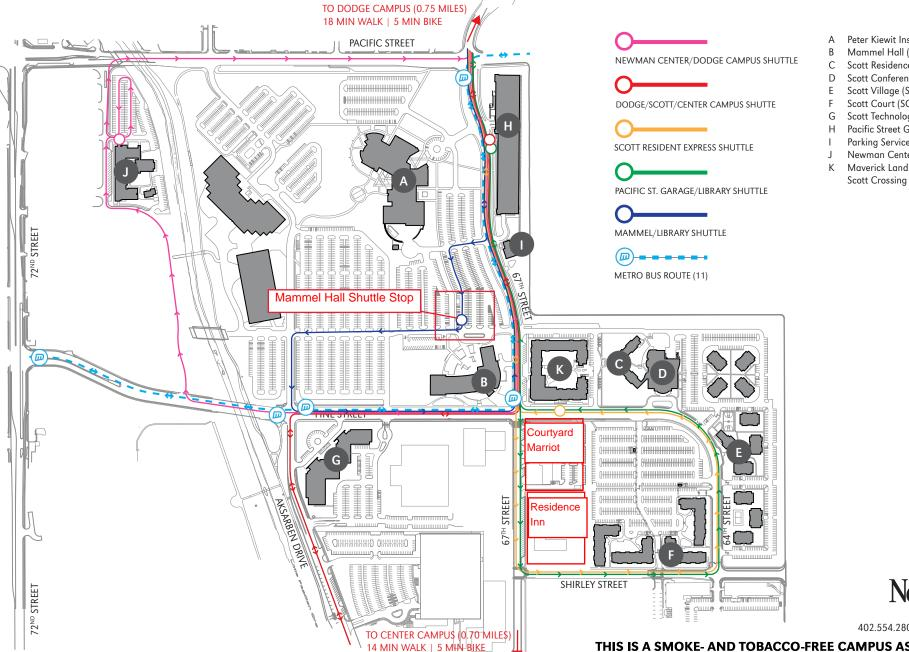




402.554.2800 | unomaha.edu

UNIVERSITY OF NEBRASKA AT OMAHA UPDATED 10/26/17

SCOTT CAMPUS TRANSPORTATION/SHUTTLE MAP



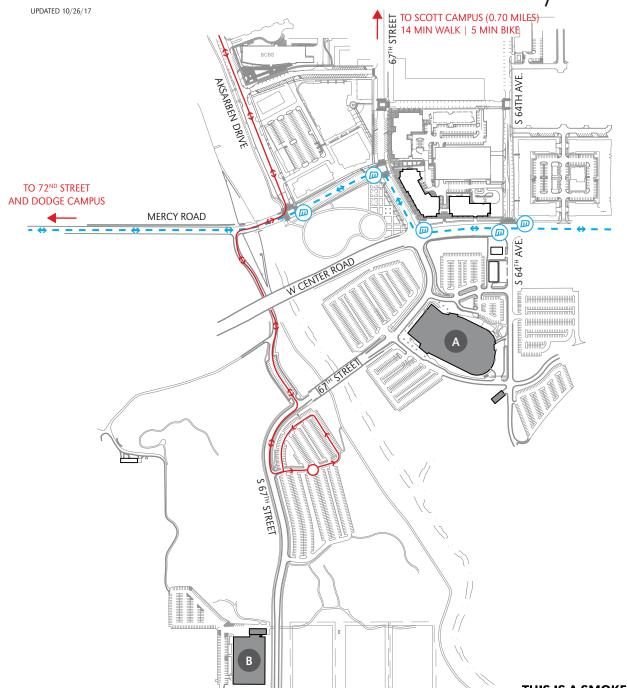
- Peter Kiewit Institute (PKI)
- Mammel Hall (MH)
- Scott Residence Hall (SRH)
- Scott Conference Center (SCC)
- Scott Village (SV)
- Scott Court (SC)
- Scott Technology Center (STC)
- Pacific Street Garage (PSG)
- Parking Services (PS)
- Newman Center (NC)
- Maverick Landing/

402.554.2800 | unomaha.edu

THIS IS A SMOKE- AND TOBACCO-FREE CAMPUS AS OF 8/22/16

UNIVERSITY OF NEBRASKA AT OMAHA CENTER CAMPUS TRANSPORTATION/SHUTTLE MAP





A Baxter Arena B Center Dome

DODGE/SCOTT/CENTER CAMPUS SHUTTE

METRO BUS ROUTE (15)

Nebraska Omaha

402.554.2800 | unomaha.edu