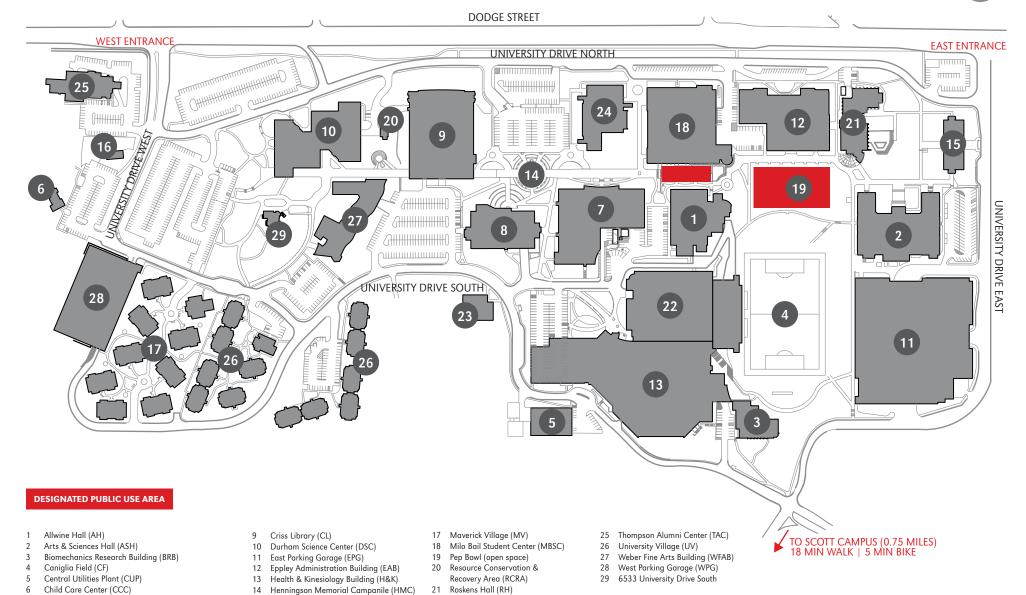


## UNIVERSITY OF NEBRASKA AT OMAHA

## DODGE CAMPUS MAP – DESIGNATED PUBLIC USE AREAS

UPDATED 02/21/18



Sapp Fieldhouse (SFH)

23 Sculpture & Ceramics Studio (SCS)

24 Strauss Performing Arts Center (SPAC)

402.554.2800 | unomaha.edu

Center (Weitz CEC)

College of Public Affairs & Community Service (CPACS)

Barbara Weitz Community Engagement

(bell tower)

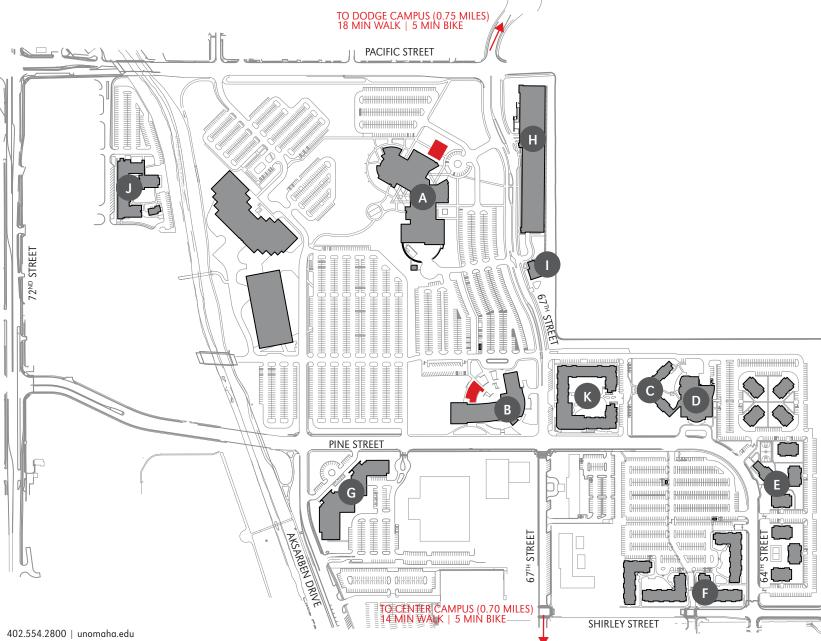
15 Kayser Hall (KH)

16 Landscape Services (LS)

THIS IS A SMOKE- AND TOBACCO-FREE CAMPUS AS OF 8/22/16

## SCOTT CAMPUS MAP – DESIGNATED PUBLIC USE AREAS





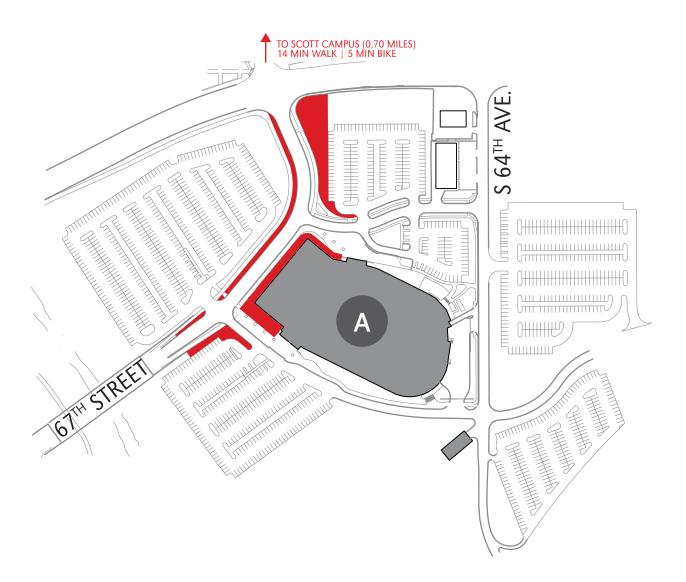
- A Peter Kiewit Institute (PKI)
- B Mammel Hall (MH)
- C Scott Residence Hall (SRH)
- D Scott Conference Center (SCC)
- E Scott Village (SV)
- F Scott Court (SC)
- G Scott Technology Center (STC)
- H Pacific Street Garage (PSG)
- I Parking Services (PS)
- J Newman Center (NC)
- K Maverick Landing/ Scott Crossing

DESIGNATED PUBLIC USE AREA



## CENTER CAMPUS MAP – DESIGNATED PUBLIC USE AREAS





**DESIGNATED PUBLIC USE AREA** 

A Baxter Arena

